

# >-27.5' PUE (12534/210) EXISTING 12" ↓ SEWERLNE

WIDTH PAE (12534/210)



r V	A A	, \_//	ß
	-"X"	SET	
		ICRE	TE

#### 1. BEARING SYSTEM SHOWN HEREON IS BASED ON THE TEXAS COORDINATE SYSTEM OF 1983. CENTRAL ZONE (4203), GRID NORTH AS ESTABLISHED FROM GPS OBSERVATION USING THE LEICA SMARTNET NAD83 (NA2011) EPOCH 2010 MULTI-YEAR CORS SOLUTION 2 (MYCS2).

DISTANCES SHOWN HEREON ARE GRID DISTANCES UNLESS OTHERWISE NOTED. AREAS SHOWN AS "MEASURED" HEREON ARE CALCULATED FROM GRID DISTANCES. TO OBTAIN SURFACE DISTANCES (NOT SURFACE AREAS) MULTIPLY BY A COMBINED SCALE FACTOR OF 1.000095370148 (CALCULATED USING GEOID12B).

3. (CM) INDICATES CONTROLLING MONUMENT FOUND AND USED TO ESTABLISH PROPERTY BOUNDARIES. 4. NO PORTION OF THIS TRACT IS WITHIN THE 100 YEAR FLOODPLAIN ACCORDING TO THE F.E.M.A. FLOOD INSURANCE RATE MAP FOR BRAZOS COUNTY AND INCORPORATED AREAS, MAP NO. 48041C0285E, EFFECTIVE DATE: MAY 16, 2012.

5. 1/2" IRON RODS WILL BE SET AT ALL LOT CORNERS AND ANGLE POINTS UNLESS NOTED

6. DISTANCES SHOWN ON CURVES ARE CHORD LENGTHS.

NOTES:

OTHERWISE.

- 7. ZONING FOR THIS TRACT IS PLANNED DEVELOPMENT MIXED USE (PD-M), ORDINANCE #2186, APPROVED ON DECEMBER 6, 2016.
- 8. THE PRIVATE DRAINAGE EASEMENTS WILL BE MAINTAINED BY THE POA, PROPERTY OWNER'S ASSOCIATION. FENCES, GRADING AND LANDSCAPING CANNOT IMPEDE THE FLOW IN THE PRIVATE DRAINAGE EASEMENT
- 9. STORM WATER DETENTION FACILITIES FOR THIS PHASE ARE LOCATED OFF SITE AND ARE TO BE MAINTAINED BY THE POA.
- 10. COMMON AREA TRAFFIC EASEMENTS PROVIDE ACCESS TO PROPERTIES WHICH DO NOT HAVE DIRECT FRONTAGE ONTO PUBLIC RIGHT-OF-WAY. ACCESS TO LOTS, SHARED PARKING AREAS AND INTERNAL DRIVEWAYS ARE ENCOMPASSED AND DOCUMENTED BY THE DECLARATION OF RESTRICTIVE COVENANTS AND EASEMENTS STATING THE SPECIFIC RIGHTS OF ALL PARTIES AND RECORDED IN THE OFFICIAL PUBLIC RECORDS OF BRAZOS COUNTY; VOLUME 11313, PAGE 1.
- 11. 18300/105 OPRBCT GRANTS PEDESTRIAN AND VEHICULAR ACCESS ACROSS COMMON AREAS 1-4, BLOCK 1, TRADITIONS 27 & COMMON AREA 1, BLOCK 1, TRADITIONS 31 FROM LAKE ATLAS DRIVE AND ACCESS FOR UTILITY INSTALL, REPAIR, ETC.
- . CONTOURS SHOWN ARE NOT FROM KERR SURVEYING, LLC. CONTOURS ARE FROM FIELD DATA ACQUIRED BY SCHULTZ ENGINEERING, LLC.
- 13. WHERE ELECTRICAL FACILITIES ARE INSTALLED, BTU HAS THE RIGHT TO INSTALL, OPERATE, RELOCATE, CONSTRUCT, RECONSTRUCT, ADD TO, MAINTAIN, INSPECT, PATROL, ENLARGE, REPAIR, REMOVE AND REPLACE SAID FACILITIES UPON, OVER, UNDER, AND ACROSS THE PROPERTY INCLUDED IN THE PUE, AND THE RIGHT OF INGRESS AND EGRESS ON PROPERTY ADJACENT TO THE PUE TO ACCESS ELECTRICAL FACILITIES.

LINE TABLE						
LINE #	LENGTH	DIRECTION				
L1	13.50'	N25°00'03"E				
L2	19.50'	S64° 59' 57"E				
L3	12.32'	S25°00'03"W				
L4	26.06'	S12° 25' 46"E				
L5	26.81'	S42° 27' 07"E				
L6	19.37'	S42° 48' 53"W				
L7	61.96'	N46°23'49"W				
L8	37.97'	S86°25'20"W				
L9	83.51'	N36° 54' 49"W				
L10	69.11'	N13°29'58"W				
L11	50.43'	N32°21'22"W				
L12	91.63'	N86°26′49"E				
L13	107.77'	N81°03'53"E				
L14	81.69'	S64° 59' 56"E				
L15	31.29'	S19° 59' 57"E				
L16	18.65'	S64° 59' 57"E				
L17	113.69'	S27° 19' 44"W				
L18	77.99'	S86°22'47"W				
L19	91.46'	N48° 52' 39"W				
L20	17.76'	S85°14'34"W				
L21	11.38'	N2° 03' 24"W				
L22	18.65'	N64° 59' 57"W				
L23	31.29'	N19° 59' 57"W				
L24	81.69'	N64° 59' 56"W				
L25	38.17'	S81°03'53"W				
L26	69.68'	S25°07'23"W				
L27	26.31'	S77° 43' 02"W				
L28	13.32'	S25°00'03"W				
L29	44.46'	S12° 51' 28"E				
L30	11.38'	N2° 03' 24"W				
L31	17.76'	S85°14'34"W				
L32	105.91'	S47° 35' 30"W				

LINE TABLE					
LINE #	LENGTH	DIRECTION			
L33	72.77'	N3° 36' 15"W			
L34	12.18'	N3° 33' 52"W			
L35	7.63 <b>'</b>	N3° 35' 54"W			
L36	17.21'	S64° 59' 57"E			
L37	56.99'	S42°24'30"E			
L38	36.95'	S64° 59' 57"E			
L39	100.86'	S42°24'30"E			
L40	2.64'	S11°02′46"W			
L41	4.00'	N25°00'03"E			
L42	23.61'	S64° 59' 57"E			
L43	0.86'	N19° 59' 57"W			
L44	65.02'	N64° 59' 57"W			
L45	15.00'	N25°00'03"E			
L46	38.39'	S66° 42' 01"W			
L47	26.76'	N64° 59' 56"W			
L48	21.20'	N24° 59' 54"E			
L49	18.08'	N81°04'38"E			
L50	12.71'	N25°00'02"E			
L51	15.00'	N64° 59' 57"W			
L52	6.67'	N25°00'03"E			
L53	41.80'	N25°00'03"E			
L54	10.00'	S64° 59' 57"E			
L55	41.80'	S25°00'03"W			
L56	8.15'	N25°00'04"E			
L57	31.83'	S64° 59' 56"E			
L58	8.15 <b>'</b>	S25°00'04"W			
L59	15.75'	N64° 59' 56"W			
L60	0.50'	S64° 59' 57"E			
L61	20.22'	S64° 59' 57"E			
L62	10.00'	N25°00'03"E			
L63	20.22'	N64° 59' 57"W			
L64	0.50'	N64° 59' 57"W			

Curve Table						
CURVE #	LENGTH	RADIUS	DELTA	TANGENT	CHORD	CHORD DIRECTION
C1	106.34'	532.00'	011°27'10"	53.35'	106.16'	S19°16'05"W
C2	90.72'	250.00'	020°47'26"	45.86'	90.22'	S12°27'06"E
C3	173.96'	332.00'	030°01'21"	89.03'	171.98'	S27°26'27"E
C4	23.37'	480.00'	002°47'20"	11.68'	23.36'	S43°21'20"W
C5	448.78'	190.00'	135 <b>°</b> 20'01"	462.51'	351.50'	N55°20'31"W
C6	115.88'	180.00'	036 <b>°</b> 53'09"	60.03'	113.89'	N06°07'05"W
C7	62.47'	80.00'	044°44'34"	32.93'	60.90'	N71°14'56"W
C8	57.65'	72.00'	045°52'48"	30.47'	56.13'	N71°49'03"W
С9	116.49'	72.00'	092°42'04"	75.48'	104.20'	N48°24'25"W
C10	116.49'	72.00'	092°42'04"	75.48'	104.20'	N48°24'25"W
C11	38.35'	72.00'	030°31'08"	19.64'	37.90'	S79°29'53"E

CERTIFICATE OF THE SURVEYOR

STATE OF TEXAS COUNTY OF BRAZOS

I, Michael Konetski, Registered Professional Land Surveyor No. 6531, in the State of Texas, hereby certify that this plat is true and correct and was prepared from an actual survey of the property and that the property markers and monuments were placed under my supervision on the ground.

\_\_, R.P.L.S. No. 6531

CERTIFICATE OF OWNERSHIP AND DEDICATION STATE OF TEXAS COUNTY OF BRAZOS

developer of the land shown on this plat, being (part of) the tract of land as conveyed to me in the Deeds Records of Brazos County in Volume 12547, Page 291 and Volume 17364, Page 183, and whose name is subscribed hereto, hereby dedicate to the use of the public forever all streets, alleys, watercourses, drains, easements and public places hereon shown for the purpose identified.

Owner Name, Title, Biocorridor Property Owners Association, Inc.

STATE OF TEXAS COUNTY OF BRAZOS

Before me, the undersigned authority, on this day personally appeared Owner Name, known to me to be the person(s) whose name(s) is/are subscribed to the foregoing instrument, and acknowledged to me that he or she executed the same for the purpose stated. Given under my hand and seal on this \_\_\_\_ day of \_\_\_\_\_, 20\_\_\_\_,

CERTIFICATE OF OWNERSHIP AND DEDICATION STATE OF TEXAS COUNTY OF BRAZOS

and developer of the land shown on this plat, being (part of) the tract of land as conveyed to me in the Official Public Records of Brazos County in Volume 4023, Page 71 and Volume 4023, Page 91, and whose name is subscribed hereto, hereby dedicate to the use of the public forever all streets, alleys, watercourses, drains, easements and public places hereon shown for the purpose identified.

Owner Name, Title, Bryan Commerce & Development, Inc.

STATE OF TEXAS COUNTY OF BRAZOS

Before me, the undersigned authority, on this day personally appeared Owner Name, known to me to be the person(s) whose name(s) is/are subscribed to the foregoing instrument, and acknowledged to me that he or she executed the same for the purpose stated.

Given under my hand and seal on this \_\_\_\_ day of \_\_\_\_, 20\_\_\_.

CERTIFICATE OF OWNERSHIP AND DEDICATION STATE OF TEXAS

COUNTY OF BRAZOS \_ Bryan/Traditions, L.P., A Texas Limited Partnership, the owner and developer of the land shown on this plat, being (part of) the tract of land as conveyed to me in the Deeds Records of Brazos County in Volume \_\_\_\_\_, Page \_\_\_\_\_, and whose name is subscribed hereto, hereby dedicate to the use of the public forever all streets, alleys, watercourses, drains, easements and public places hereon shown for the purpose identified.

Bryan/Traditions, L.P. By Traditions Acquisitions Partnership, L.P., Its General Partner, By

#### STATE OF TEXAS COUNTY OF BRAZOS

Before me, the undersigned authority, on this day personally appeared Owner Name, known to me to be the person(s) whose name(s) is/are subscribed to the foregoing instrument, and acknowledged to me that he or she executed the same for the purpose stated. Given under my hand and seal on this \_\_\_\_ day of \_\_\_\_\_, 20\_\_\_\_,

APPROVAL OF THE CITY PLANNER

I, \_\_\_\_\_, the undersigned, City Planner and/or designated Secretary of the Planning and Zoning Commission of the City of Bryan, hereby certify that this plat is in compliance with the appropriate codes and ordinances of the City of Bryan and was approved on the \_\_\_\_ day of \_\_\_\_\_, 20\_\_\_.

APPROVAL OF THE CITY ENGINEER

this plat is in compliance with the appropriate codes and ordinances of the City of Bryan and was approved on the \_\_\_\_ day of \_\_\_\_\_, 20\_\_\_,

APPROVAL OF PLANNING AND ZONING COMMISSION

\_\_, Chair of the Planning and Zoning Commission of the City of Bryan, State of Texas, hereby certify that the attached plat was duly filed for approval with the Planning and Zoning Commission of the City of Bryan on the \_\_\_\_ day of \_\_\_\_\_ 20\_\_ and same was duly approved on the \_\_\_\_ day of \_\_\_\_\_, 20\_\_ by said Commission

Chai

STATE OF TEXAS COUNTY OF BRAZOS

County, do hereby certify that this plat together with its certificates of authentication was filed for record by my office the\_\_\_\_day of\_\_\_\_\_, 20\_\_\_, in the Official Records of Brazos County in Volume\_\_\_\_, Page\_\_\_\_.

### \_\_\_,TITLE OF Biocorridor Property Owners Association, Inc., the owner and

Notary Public, Brazos County, Texas

Bryan Commerce & Development, Inc., the owner

Notary Public, Brazos County, Texas

Notary Public, Brazos County, Texas

City Planner, Bryan, Texas

\_\_\_, the undersigned, City Engineer of the City of Bryan, hereby certify that

City Engineer, Bryan, Texas

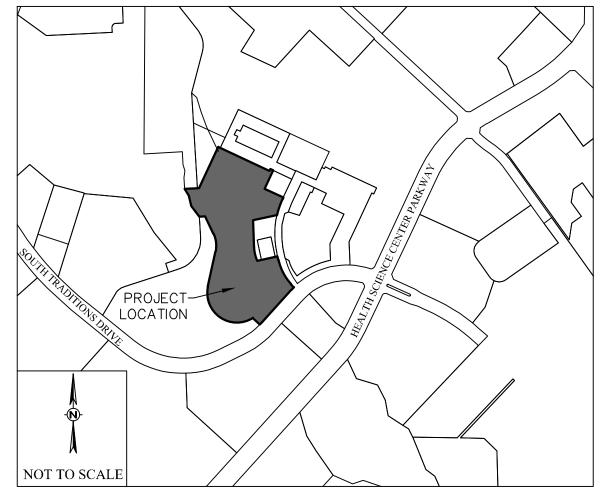
Planning & Zoning Commission Bryan, Texas

\_\_\_\_, County Clerk in and for said

County Clerk Brazos County, Texas

LEGEND PROPERTY BOUNDARY \_\_\_\_\_ LOT LINE ---- ---- PROPOSED PUBLIC UTILITY EASEMENT (P.U.E) — — — — — — — — — — — — PROPOSED PUBLIC DRAINAGE EASEMENT (P.D.E) — · — · PROPOSED PRIVATE DRAINAGE EASEMENT (Pr.D.E - EXISTING PUBLIC ACCESS EASEMENT (P.A.E.) LOT CORNER - 1/2" IRON ROD SET WITH BLUE PLASTIC CAPS STAMPED "KERR SURVEYING" UNLESS OTHERWISE NOTED. CONTROLLING MONUMENT FOUND AND USED TO ESTABLISH PROPERTY LINES (CM) OFFICIAL PUBLIC RECORDS OF BRAZOS COUNTY, OPRBCT RECORDING INFORMATION ROW RIGHT-OF-WAY





## FINAL PLAT

THE TRADITIONS SUBDIVISION PHASE 33

> 9.820 ACRES BLOCK 1, LOTS 2R-4R COMMON AREAS 1R-2R

**BEING A REPLAT** 

OF

THE TRADITIONS SUBDIVISION, PHASE 27 COMMON AREA 1, VOL. 12534 PG. 210 THE TRADITIONS SUBDIVISION, PHASE 33 BLOCK 1, COMMON AREA 1 VOL. 15731 PG. 163 A PORTION OF A CALLED 8.176 ACRE TRACT. VOL. 18300 PG. 115 A PORTION OF A CALLED 87.20 ACRE TRACT, VOL. 4023 PG. 71 A PORTION OF A CALLED 324.83 ACRE TRACT VOL. 4023 PG. 91 J.H. JONES LEAGUE, A-26 BRYAN, BRAZOS COUNTY, TEXAS SURVEYOR:

OWNER/

OWNER/ OWNER/ **DEVELOPER:** 

Inc.

3989 North Shore Drive

Bryan, TX 77807

DEVELOPER: DEVELOPER Biocorridor Property Bryan Commerce & Bryan/Traditons, L.P. Owners Association, Development, Inc. 3989 North Shore Drive P.O. Box 1000

Bryan, TX 77805

Kerr Surveying, LLC 1718 Briarcrest Dr. Bryan, TX 77807 Bryan, TX 77802 (979) 268-3195 TBPELS FIRM # 10018500 SURVEYS@KERRSURVEYING.NET

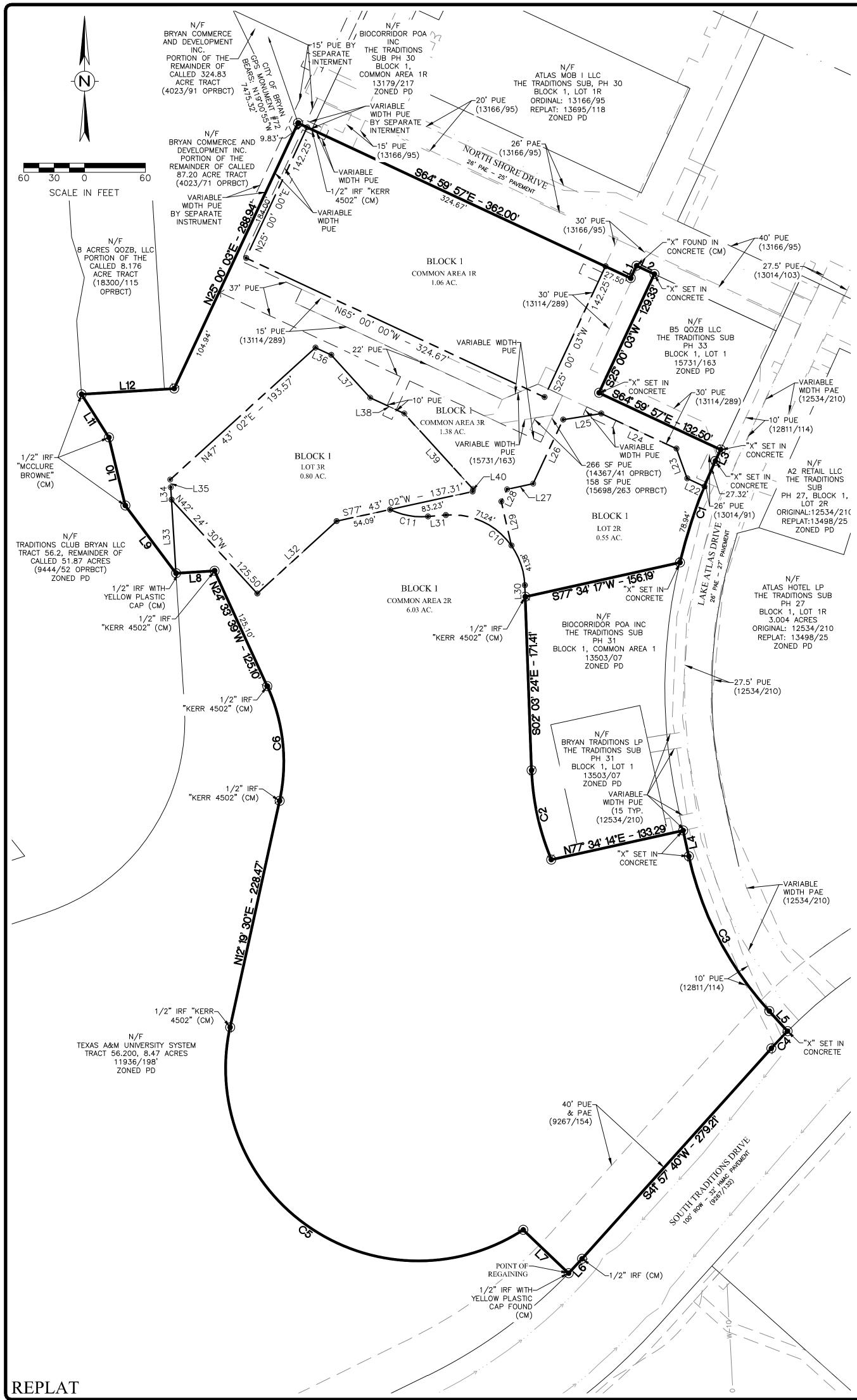
KERR

JOB 24-921

SCALE 1'' = 60' NOVEMBER, 2024 **ENGINEER:** 

TBPE NO. 12327 911 SOUTHWEST PKWY E College Station, Texas 77840 \*\*\* (979) 764-3900

SHEET 1 OF 3



	LINE T	ABLE				
LINE # LENGTH DIRECTION						
L1	13.50'	N25°00'03"E				
L2	19.50'	S64° 59' 57"E				
L3	12.32'	S25°00'03"W				
L4	26.06'	S12° 25' 46"E				
L5	26.81'	S42° 27' 07"E				
L6	19.37'	S42°48'53"W				
L7	61.96'	N46° 23' 49"W				
L8	37.97'	S86° 25' 20"W				
L9	83.51'	N36°54'49"W				
L10	69.11'	N13°29'58"W				
L11	50.43'	N32°21'22"W				
L12	91.63'	N86° 26' 49"E				
L13	107.77'	N81° 03' 53"E				
L14	81.69'	S64° 59' 56"E				
L15	31.29'	S19° 59' 57"E				
L16	18.65'	S64° 59' 57"E				
L17	113.69'	S27°19′44"W				
L18	77.99'	S86°22'47"W				
L19	91.46'	N48° 52' 39"W				
L20	17.76'	S85° 14' 34"W				
L21	11.38'	N2°03'24"W				
L22	18.65'	N64° 59' 57"W				
L23	31.29'	N19° 59' 57"W				
L24	81.69'	N64° 59' 56"W				
L25	38.17'	S81°03'53"W				
L26	69.68'	S25° 07' 23"W				
L27	26.31'	S77° 43' 02"W				
L28	13.32'	S25°00'03"W				
L29	44.46'	S12° 51' 28"E				
L30	11.38'	N2° 03' 24"W				
L31	17.76'	S85°14'34"W				
L32	105.91'	S47° 35' 30"W				

	LINE T	ABI F
LINE #	LENGTH	DIRECTION
L33	72.77'	N3° 36' 15"W
L34	12.18'	N3° 33' 52"W
L35	7.63'	N3° 35' 54"W
L35	17.21'	S64° 59' 57"E
L30 L37		
	56.99'	S42° 24' 30"E
L38	36.95'	S64° 59' 57"E
L39	100.86'	S42°24'30"E
L40	2.64'	S11° 02' 46"W
L41	4.00'	N25°00'03"E
L42	23.61'	S64° 59' 57"E
L43	0.86'	N19° 59' 57"W
L44	65.02'	N64° 59' 57"W
L45	15.00'	N25°00'03"E
L46	38.39'	S66° 42' 01"W
L47	26.76'	N64° 59' 56"W
L48	21.20'	N24° 59' 54"E
L49	18.08'	N81° 04' 38"E
L50	12.71'	N25°00'02"E
L51	15.00'	N64° 59' 57"W
L52	6.67'	N25°00'03"E
L53	41.80'	N25°00'03"E
L54	10.00'	S64° 59' 57"E
L55	41.80'	S25°00'03"W
L56	8.15 <b>'</b>	N25°00'04"E
L57	31.83'	S64° 59' 56"E
L58	8.15'	S25°00'04"W
L59	15.75'	N64° 59' 56"W
L60	0.50'	S64° 59' 57"E
L61	20.22'	S64° 59' 57"E
L62	10.00'	N25°00'03"E
L63	20.22'	N64° 59' 57"W
L64	0.50'	N64° 59' 57"W

	Curve Table						
CURVE #	LENGTH	RADIUS	DELTA	TANGENT	CHORD	CHORD DIRECTION	
C1	106.34'	532.00'	011°27'10"	53.35'	106.16'	S19°16'05"W	
C2	90.72'	250.00'	020°47'26"	45.86'	90.22'	S12°27'06"E	
C3	173.96'	332.00'	030°01'21"	89.03'	171.98'	S27°26'27"E	
C4	23.37'	480.00'	002°47'20"	11.68'	23.36'	S43°21'20"W	
C5	448.78'	190.00'	135°20'01"	462.51'	351.50'	N55°20'31"W	
C6	115.88'	180.00'	036°53'09"	60.03'	113.89'	N06°07'05"W	
C7	62.47'	80.00'	044°44'34"	32.93'	60.90'	N71°14'56"W	
C8	57.65'	72.00'	045°52'48"	30.47'	56.13'	N71°49'03"W	
С9	116.49'	72.00'	092°42'04"	75.48'	104.20 <b>'</b>	N48°24'25"W	
C10	116.49'	72.00'	092 <b>°</b> 42'04"	75.48'	104.20'	N48°24'25"W	
C11	38.35'	72.00'	030°31'08"	19.64'	37.90'	S79°29'53"E	

FIELD NOTES DESCRIPTION OF AN 9.820 ACRE TRACT JOHN H. JONES LEAGUE SURVEY, ABSTRACT NO. 26

BRYAN, BRAZOS COUNTY, TEXAS A FIELD NOTES DESCRIPTION OF 9.820 ACRES IN THE JOHN H. JONES LEAGUE SURVEY, ABSTRACT NO.

26, IN BRYAN, BRAZOS COUNTY, TEXAS, BEING A PORTION OF A CALLED 8.176 ACRE TRACT OF LAND DESCRIBED IN A DEED TO 8 ACRES QOZB, LLC RECORDED IN VOLUME 18300, PAGE 115 OF THE OFFICIAL PUBLIC RECORDS OF BRAZOS COUNTY, TEXAS (OPRBCT), ALL OF COMMON AREA 1 OF THE TRADITIONS SUBDIVISION PHASE 27 FILED IN VOLUME 12534, PAGE 210 (OPRBCT), ALL OF COMMON AREA 1, BLOCK 1, OF THE TRADITIONS SUBDIVISION PHASE 33 FILED IN VOLUME 15731, PAGE 163 (OPRBCT), A PORTION OF THE REMAINDER OF A CALLED 87.20 ACRE TRACT OF LAND DESCRIBED IN A DEED TO BRYAN COMMERCE AND DEVELOPMENT, INC. RECORDED IN VOLUME 4023, PAGE 71 (OPRBCT) AND A PORTION OF THE REMAINDER OF A CALLED 324.83 ACRE TRACT OF LAND DESCRIBED IN A DEED TO BRYAN COMMERCE AND DEVELOPMENT, INC. RECORDED IN VOLUME 4023, PAGE 91 (OPRBCT); SAID 9.820 ACRES BEING MORE PARTICULARLY DESCRIBED BY METES AND BOUNDS AS FOLLOWS:

BEGINNING AT A 1/2 INCH IRON ROD FOUND (ALL 1/2 INCH IRON RODS FOUND WITH YELLOW PLASTIC CAPS STAMPED 'KERR 4502" UNLESS NOTED OTHERWISE) ON THE NORTHWEST SIDE OF SAID SOUTH TRADITIONS DRIVE AT THE SOUTH CORNER OF SAID PHASE 27, SAME BEING THE SOUTHEAST CORNER OF A CALLED 8.47 ACRE TRACT OF LAND DESCRIBED IN A DEED TO THE TEXAS A&M UNIVERSITY SYSTEM RECORDED IN VOLUME 11936, PAGE 198 (OPRBCT); THENCE, WITH THE COMMON LINE OF SAID PHASE 27 AND SAID 8.47 ACRE TRACT, THE FOLLOWING SIX

(6) COURSES AND DISTANCES: 1)N 46° 23' 49" W, A DISTANCE OF 61.96 FEET TO A 1/2 INCH IRON ROD SET (ALL 1/2 INCH IRON RODS SET WITH BLUE PLASTIC CAPS STAMPED "KERR SURVEYING") AT A POINT OF CURVATURE; 2) WITH A NON-TANGENT CURVE TO THE RIGHT, HAVING A RADIUS OF 190.00 FEET, AN ARC LENGTH OF 448.78 FEET, A DELTA ANGLE OF 135° 20' 01", AND A CHORD WHICH BEARS N 55° 20' 31"

A DISTANCE OF 351.50 FEET, TO A 1/2 INCH IRON ROD FOUND FOR THE END POINT OF SAID CURVE:

3)N 12° 19' 30" E, A DISTANCE OF 228.47 FEET TO A 1/2 INCH IRON ROD FOUND FOR A POINT OF CURVATURE;

4) WITH A TANGENT CURVE TO THE LEFT, HAVING A RADIUS OF 180.00 FEET, AN ARC LENGTH OF 115.88 FEET, A DELTA ANGLE OF 36° 53' 09", AND A CHORD WHICH BEARS N 06° 07' 05" W, A DISTANCE OF 113.89 FEET, TO A 1/2 INCH IRON ROD FOUND FOR THE END POINT OF SAID CURVE:

5)N 24° 33' 39" W, A DISTANCE OF 125.10 FEET TO A 1/2 INCH IRON ROD FOUND; 6)S 86° 25' 20" W, A DISTANCE OF 37.97 FEET TO A 1/2 INCH IRON ROD WITH YELLOW PLASTIC CAP FOUND AT THE NORTHWEST CORNER OF SAID 8.47 ACRE TRACT, A SOUTHWEST CORNER OF SAID PHASE 27, THE SOUTH CORNER OF SAID 8.176 ACRE TRACT, AND A SOUTHEAST CORNER OF

THE REMAINDER OF A CALLED 51.87 ACRE TRACT OF LAND DESCRIBED IN A DEED TO TRADITIONS CLUB BRYAN, LLC RECORDED IN VOLUME 9444, PAGE 52 (OPRBCT);

THENCE, WITH THE WEST LINE OF SAID 8.176 ACRE TRACT, SAME BEING THE EAST LINE OF SAID TRADITIONS CLUB TRACT, THE FOLLOWING THREE (3) COURSES AND DISTANCES:

1)N 36° 54' 49" W, A DISTANCE OF 83.51 FEET TO A 1/2 INCH IRON ROD WITH YELLOW PLASTIC CAP STAMPED 'MCCLURE BROWNE' FOUND; 2) N 13° 29' 58" W, A DISTANCE OF 69.11 FEET TO A 1/2 INCH IRON ROD WITH YELLOW PLASTIC CAP STAMPED 'MCCLURE BROWNE' FOUND; 3) N 32° 21' 22" W, A DISTANCE OF 50.43 FEET TO A 1/2 INCH IRON ROD WITH YELLOW PLASTIC CAP STAMPED 'MCCLURE BROWNE' FOUND;

THENCE, SEVERING SAID 8.176 ACRE TRACT AND THROUGH SAID PORTION OF REMAINDER OF CALLED 87.20 ACRE TRACT, N 86° 26' 49" E A DISTANCE OF 91.63 FEET TO A 1/2 INCH IRON ROD SET;

THENCE, SEVERING SAID PORTION OF REMAINDER OF CALLED 87.20 ACRE TRACT AND SAID PORTION OF REMAINDER OF CALLED 324.83 ACRE TRACT, N 25° 00' 03" E A DISTANCE OF 288.94 FEET TO A 1/2 INCH IRON ROD SET; FOR REFERENCE, THE CITY OF BRYAN GPS MONUMENT #72 BEARS N 19° 00' 55" W A DISTANCE OF 7,475.32 FEET;

THENCE, PARTLY SEVERING SAID PORTION OF REMAINDER OF CALLED 324.83 ACRE TRACT AND PARTLY WITH THE SOUTH LINE OF COMMON AREA 1, BLOCK 1, TRADITIONS PHASE 30 (13695/118 OPRBCT) COMMON WITH THE NORTH LINE OF SAID COMMON AREA 1, BLOCK 1, TRADITIONS PHASE 33, S 64° 59' 57" E. PASSING AT A DISTANCE OF 15.00 FEET A 1/2 INCH IRON ROD FOUND ON THE SOUTHEAST LINE OF SAID PORTION OF REMAINDER OF CALLED 324.83 ACRE TRACT MARKING THE WEST CORNER OF SAID COMMON AREA 1, BLOCK 1, THE TRADITIONS SUBDIVISION PHASE 30 AND THE NORTH CORNER OF SAID COMMON AREA 1, BLOCK 1, THE TRADITIONS SUBDIVISION PHASE 33, AND CONTINUING FOR A TOTAL DISTANCE OF 362.00 FEET TO A 1/2 INCH IRON ROD SET;

THENCE, CONTINUING WITH THE COMMON LINES OF SAID COMMON AREA 1, BLOCK 1, TRADITIONS PHASE 33 AND SAID COMMON AREA 1, BLOCK 1, TRADITIONS PHASE 30 FOR THE FOLLOWING TWO (2) COURSES AND DISTANCES:

1)N 25° 00' 03" E A DISTANCE OF 13.50 FEET TO AN "X" FOUND IN CONCRETE; 2) S 64° 59' 57" E A DISTANCE OF 19.50 FEET TO AN "X" SET IN CONCRETE ON A SOUTHWEST LINE OF SAID COMMON AREA 1, BLOCK 1, PHASE 30 MARKING THE NORTH CORNER OF LOT 1, BLOCK 1 OF SAID TRADITIONS SUBDIVISION PHASE 33 AND AN EAST CORNER OF SAID COMMON AREA 1, BLOCK 1, TRADITIONS PHASE 33;

THENCE, WITH THE COMMON LINES OF SAID LOT 1, BLOCK 1, TRADITIONS PHASE 33 AND SAID COMMON AREA 1, BLOCK 1, TRADITIONS PHASE 33 FOR THE FOLLOWING TWO (2) COURSES AND DISTANCES:

1)S 25° 00' 03" W A DISTANCE OF 129.33 FEET TO AN "X" SET IN CONCRETE; 2) S 64° 59' 57" E A DISTANCE OF 132.50 FEET TO AN "X" SET IN CONCRETE ON THE NORTHWEST LINE OF COMMON AREA 2. THE TRADITIONS SUBDIVISION PHASE 27 MARKING THE SOUTH CORNER OF SAID LOT 1, BLOCK 1, PHASE 33 AND AN EAST CORNER OF SAID COMMON AREA 1, BLOCK 1, PHASE 33;

THENCE, WITH SAID COMMON AREA 2, PHASE 27, AND SAID COMMON AREA 1, BLOCK 1, PHASE 33, S 25° 00' 03" W A DISTANCE OF 12.32 FEET TO AN "X" SET IN CONCRETE:

THENCE, WITH SAID WEST BOUNDARY OF COMMON AREA 2, PHASE 27 COMMON WITH THE EAST BOUNDARY OF SAID COMMON AREA 1, BLOCK 1, PHASE 33 AND THE EAST BOUNDARY OF A PORTION OF SAID REMAINDER OF CALLED 324.83 ACRE TRACT, WITH A CURVE TO THE LEFT HAVING A RADIUS OF 532.00 FEET, AN ARC LENGTH OF 106.34 FEET, A DELTA ANGLE OF 11° 27' 10", AND A CHORD WHICH BEARS S 19º 16' 05" W A DISTANCE OF 106.16 FEET TO AN "X" SET IN CONCRETE ON SAID WEST BOUNDARY OF COMMON AREA 2, PHASE 27, MARKING THE NORTHEAST CORNER OF COMMON AREA 1, BLOCK 1, THE TRADITIONS SUBDIVISION PHASE 31 (13503/7 OPRBCT) AND A SOUTHEAST CORNER OF SAID PORTION OF REMAINDER OF CALLED 324.83 ACRE TRACT;

THENCE, WITH THE NORTH LINE OF COMMON AREA 1, BLOCK 1, PHASE 31 AND A SOUTH LINE OF SAID PORTION OF REMAINDER OF CALLED 324.83 ACRE TRACT, S 77° 34' 17" W A DISTANCE OF 156.19 FEET TO A 1/2 INCH IRON ROD FOUND ON AN EAST LINE OF SAID COMMON AREA 1, PHASE 27 MARKING THE NORTHWEST CORNER OF SAID COMMON AREA 1, BLOCK 1, PHASE 31 AND THE SOUTH CORNER OF SAID PORTION OF REMAINDER OF CALLED 324.83 ACRE TRACT;

THENCE, WITH THE COMMON LINES OF SAID COMMON AREA 1, BLOCK 1, PHASE 31 AND SAID COMMON AREA 1, PHASE 27 FOR THE FOLLOWING TWO (2) COURSES AND DISTANCES:

1)S 02° 03' 24" E A DISTANCE OF 171.41 FEET TO A 1/2 INCH IRON ROD SET; 2) WITH A CURVE TO THE LEFT HAVING A RADIUS OF 250.00 FEET, AN ARC LENGTH OF 90.72 FEET, A DELTA ANGLE OF 20° 47' 26", AND A CHORD WHICH BEARS S 12° 27' 06" E A DISTANCE OF 90.22 FEET TO A 1/2 INCH IRON ROD SET;

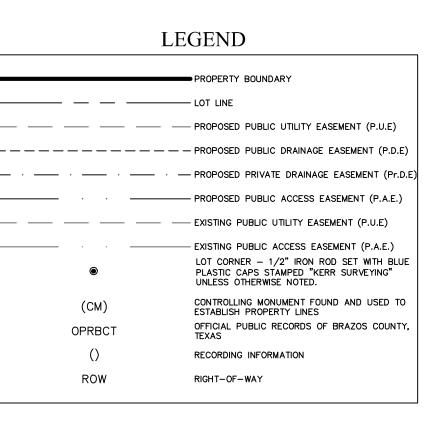
THENCE, WITH A NORTH LINE OF SAID COMMON AREA 1, PHASE 27, PARTLY WITH THE SOUTH LINES OF SAID COMMON AREA 1, BLOCK 1, PHASE 31, AND LOT 1, BLOCK 1, PHASE 31, N 77° 34' 14" E A DISTANCE OF 133.29 FEET TO AN "X" SET IN CONCRETE ON SAID WEST BOUNDARY OF COMMON AREA 2, PHASE 27 MARKING THE SOUTHEAST CORNER OF SAID COMMON AREA 1, BLOCK 1, PHASE 31 AND A NORTHEAST CORNER OF SAID COMMON AREA 1, PHASE 27;

THENCE, WITH THE COMMON LINES OF SAID COMMON AREA 1 AND COMMON AREA 2, PHASE 27 FOR THE FOLLOWING THREE (3) COURSES AND DISTANCES:

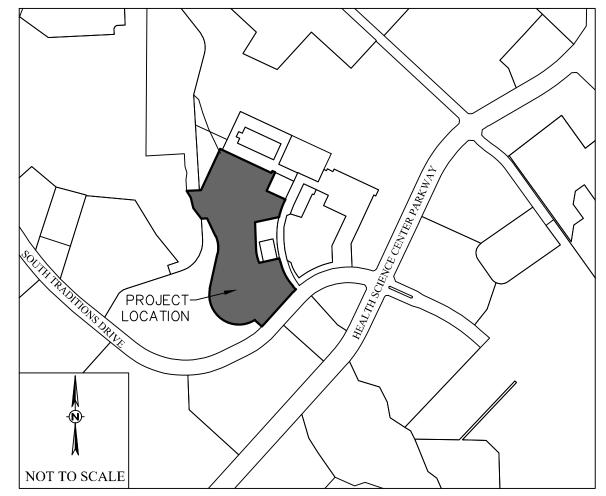
1)S 12° 25' 46" E A DISTANCE OF 26.06 FEET TO AN "X" SET IN CONCRETE; 2) WITH A TANGENT CURVE TO THE LEFT HAVING A RADIUS OF 332.00 FEET, AN ARC LENGTH OF 173.96 FEET, A DELTA ANGLE OF 30° 01' 21", AND A CHORD WHICH BEARS S 27° 26' 27" E A DISTANCE OF 171.98 FEET TO A 1/2 INCH IRON ROD SET; 3) S 42° 27' 07" E A DISTANCE OF 26.81 FEET TO AN "X" SET IN CONCRETE IN A CURVE ON THE NORTHWEST LINE OF SOUTH TRADITIONS DRIVE (100' WIDE RIGHT-OF-WAY, 9267/132 OPRBCT) FOR THE SOUTH CORNER OF SAID COMMON AREA 2, PHASE 27, THE EAST CORNER OF SAID COMMON AREA 1, PHASE 27 AND THE EAST CORNER HEREOF;

THENCE, WITH THE NORTHWEST LINE OF SOUTH TRADITIONS DRIVE, SAME BEING THE SOUTHEAST LINE OF SAID PHASE 27, THE FOLLOWING THREE (3) COURSES AND DISTANCES:

1)WITH A CURVE TO THE LEFT, HAVING A RADIUS OF 480.00 FEET, AN ARC LENGTH OF 23.37 FEET, A DELTA ANGLE OF 02° 47' 20", AND A CHORD WHICH BEARS S 43° 21' 20" W, A DISTANCE OF 23.36 FEET, TO A 1/2 INCH IRON ROD SET FOR THE END POINT OF SAID CURVE; 2)S 41° 57' 40" W, A DISTANCE OF 279.21 FEET TO A 1/2 INCH IRON ROD FOUND WITH NO CAP; 3)S 42° 48' 53" W, A DISTANCE OF 19.37 FEET TO THE POINT OF BEGINNING HEREOF AND CONTAINING 9.820 ACRES OF LAND, MORE OR LESS.







### FINAL PLAT

### THE TRADITIONS SUBDIVISION PHASE 33

9.820 ACRES BLOCK 1, LOTS 2R-4R COMMON AREAS 1R-2R

**BEING A REPLAT** 

#### OF

THE TRADITIONS SUBDIVISION, PHASE 27 COMMON AREA 1. VOL. 12534 PG. 210 THE TRADITIONS SUBDIVISION, PHASE 33 BLOCK 1, COMMON AREA 1 VOL. 15731 PG. 163 A PORTION OF A CALLED 8.176 ACRE TRACT. VOL. 18300 PG. 115 A PORTION OF A CALLED 87.20 ACRE TRACT, VOL. 4023 PG. 71 A PORTION OF A CALLED 324.83 ACRE TRACT VOL. 4023 PG. 91

J.H. JONES LEAGUE, A-26 BRYAN, BRAZOS COUNTY, TEXAS

OWNER/ OWNER/ **DEVELOPER:** 

Inc.

3989 North Shore Drive

Bryan, TX 77807

**DEVELOPER:** 

P.O. Box 1000

Bryan, TX 77805

OWNER/ DEVELOPER Biocorridor Property Bryan Commerce & Bryan/Traditons, L.P.

Bryan, TX 77807

Kerr Surveying, LLC Owners Association, Development, Inc. 3989 North Shore Drive 1718 Briarcrest Dr. Bryan, TX 77802 (979) 268-3195 TBPELS FIRM # 10018500 SURVEYS@KERRSURVEYING.NET

JOB 24-921

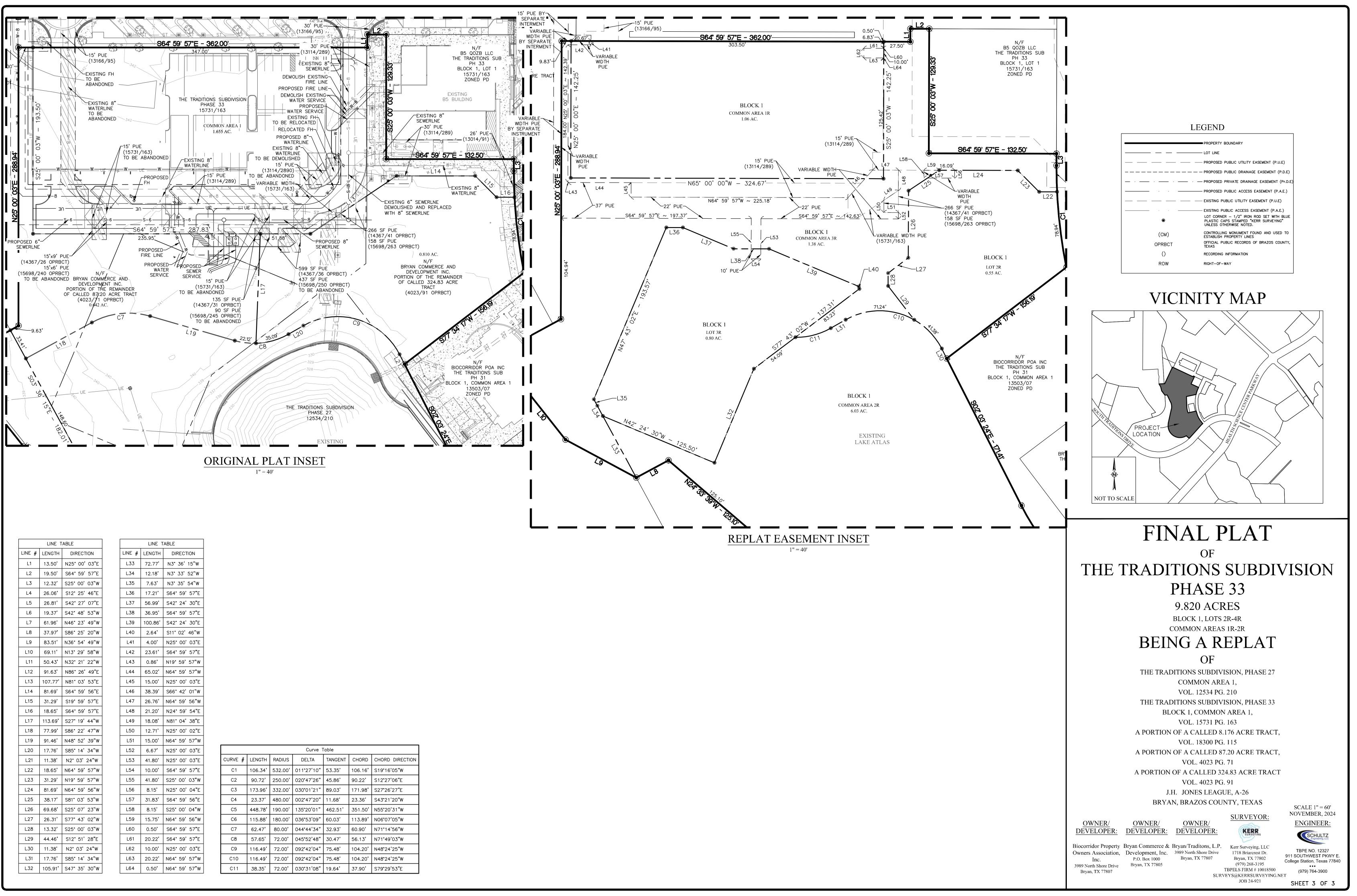
SURVEYOR:

KERR

SCALE 1'' = 60' NOVEMBER, 2024 **ENGINEER:** SCHULTZ Engineering, LLC

TBPE NO. 12327 911 SOUTHWEST PKWY E College Station, Texas 77840 \*\*\* (979) 764-3900

SHEET 2 OF 3



	LINE T	ABLE
LINE #	LENGTH	DIRECTION
L1	13.50'	N25°00'03"E
L2	19.50'	S64° 59' 57"E
L3	12.32'	S25°00'03"W
L4	26.06'	S12° 25' 46"E
L5	26.81'	S42° 27' 07"E
L6	19.37'	S42°48'53"W
L7	61.96'	N46°23′49"W
L8	37.97'	S86°25'20"W
L9	83.51'	N36° 54' 49"W
L10	69.11'	N13°29'58"W
L11	50.43'	N32°21'22"W
L12	91.63'	N86° 26' 49"E
L13	107.77'	N81° 03' 53"E
L14	81.69'	S64° 59' 56"E
L15	31.29'	S19° 59' 57"E
L16	18.65'	S64° 59' 57"E
L17	113.69'	S27° 19' 44"W
L18	77.99'	S86°22'47"W
L19	91.46'	N48° 52' 39"W
L20	17.76'	S85°14'34"W
L21	11.38'	N2° 03' 24"W
L22	18.65'	N64° 59' 57"W
L23	31.29'	N19° 59' 57"W
L24	81.69'	N64° 59' 56"W
L25	38.17'	S81° 03' 53"W
L26	69.68'	S25° 07' 23"W
L27	26.31'	S77° 43' 02"W
L28	13.32'	S25°00'03"W
L29	44.46'	S12° 51' 28"E
L30	11.38'	N2° 03' 24"W

LINE #LENGTHDIRECTIONL3372.77'N3* 36' 15"WL3412.18'N3* 33' 52"WL357.63'N3* 35' 54"WL3617.21'S64* 59' 57"EL3756.99'S42* 24' 30"EL3836.95'S64* 59' 57"EL39100.86'S42* 24' 30"EL402.64'S11* 02' 46"WL414.00'N25* 00' 03"EL4223.61'S64* 59' 57"EL430.86'N19* 59' 57"WL4465.02'N64* 59' 57"WL4515.00'N25* 00' 03"EL4638.39'S66* 42' 01"WL4726.76'N64* 59' 56"WL4821.20'N24* 59' 54"EL4918.08'N81* 04' 38"EL5012.71'N25* 00' 02"EL5115.00'N64* 59' 57"WL526.67'N25* 00' 03"EL5410.00'S64* 59' 57"EL5541.80'S25* 00' 03"EL568.15'N25* 00' 03"EL588.15'S25* 00' 04"W							
L33         72.77'         N3* 36'         15"W           L34         12.18'         N3* 33'         52"W           L35         7.63'         N3* 35'         54"W           L36         17.21'         S64* 59'         57"E           L37         56.99'         S42* 24'         30"E           L38         36.95'         S64* 59'         57"E           L39         100.86'         S42* 24'         30"E           L40         2.64'         S11* 02'         46"W           L41         4.00'         N25* 00'         03"E           L42         23.61'         S64* 59'         57"W           L43         0.86'         N19* 59'         57"W           L44         65.02'         N64* 59'         57"W           L45         15.00'         N25* 00'         03"E           L46         38.39'         S66* 42'         01"W           L47         26.76'         N64* 59'         56"W           L48         21.20'         N24* 59'         54"E           L49         18.08'         N81* 04'         38"E           L50         12.71'         N25* 00'         03"E           L51		LINE TABLE					
L34         12.18'         N3* 33'         52"W           L35         7.63'         N3* 35'         54"W           L36         17.21'         S64* 59'         57"E           L37         56.99'         S42* 24'         30"E           L38         36.95'         S64* 59'         57"E           L39         100.86'         S42* 24'         30"E           L40         2.64'         S11* 02'         46"W           L41         4.00'         N25* 00'         03"E           L42         23.61'         S64* 59'         57"W           L43         0.86'         N19* 59'         57"W           L44         65.02'         N64* 59'         57"W           L44         65.02'         N64* 59'         56"W           L44         65.02'         N25* 00'         03"E           L45         15.00'         N25* 00'         03"E           L46         38.39'         S66* 42'         01"W           L47         26.76'         N64* 59'         54"E           L49         18.08'         N81* 04'         38"E           L50         12.71'         N25* 00'         03"E           L51	LINE #	LENGTH	DIRECTION				
L35         7.63'         N3* 35' 54"W           L36         17.21'         S64* 59' 57"E           L37         56.99'         S42* 24' 30"E           L38         36.95'         S64* 59' 57"E           L39         100.86'         S42* 24' 30"E           L40         2.64'         S11* 02' 46"W           L41         4.00'         N25* 00' 03"E           L42         23.61'         S64* 59' 57"E           L43         0.86'         N19* 59' 57"W           L44         65.02'         N64* 59' 57"W           L45         15.00'         N25* 00' 03"E           L46         38.39'         S66* 42' 01"W           L47         26.76'         N64* 59' 56"W           L48         21.20'         N24* 59' 54"E           L49         18.08'         N81* 04' 38"E           L50         12.71'         N25* 00' 02"E           L51         15.00'         N64* 59' 57"W           L52         6.67'         N25* 00' 03"E           L51         15.00'         N64* 59' 57"W           L52         6.67'         N25* 00' 03"E           L53         41.80'         N25* 00' 03"E           L54         10.00'	L33	72.77'	N3° 36' 15"W				
L36         17.21'         S64*         59'         57"E           L37         56.99'         S42*         24'         30"E           L38         36.95'         S64*         59'         57"E           L39         100.86'         S42*         24'         30"E           L40         2.64'         S11*         02'         46"W           L41         4.00'         N25*         00'         03"E           L42         23.61'         S64*         59'         57"E           L43         0.86'         N19*         59'         57"W           L44         65.02'         N64*         59'         57"W           L45         15.00'         N25*         00'         03"E           L46         38.39'         S66*         42'         01"W           L47         26.76'         N64*         59'         56"W           L48         21.20'         N24*         59'         54"E           L50         12.71'         N25*         00'         03"E           L51         15.00'         N64*         59'         57"W           L52         6.67'         N25*         00'         03"	L34	12.18'	N3° 33' 52"W				
L37         56.99'         S42° 24' 30"E           L38         36.95'         S64° 59' 57"E           L39         100.86'         S42° 24' 30"E           L40         2.64'         S11° 02' 46"W           L41         4.00'         N25° 00' 03"E           L42         23.61'         S64° 59' 57"E           L43         0.86'         N19° 59' 57"W           L44         65.02'         N64° 59' 57"W           L45         15.00'         N25° 00' 03"E           L46         38.39'         S66° 42' 01"W           L47         26.76'         N64° 59' 56"W           L48         21.20'         N24° 59' 54"E           L49         18.08'         N81° 04' 38"E           L50         12.71'         N25° 00' 02"E           L51         15.00'         N64° 59' 57"W           L52         6.67'         N25° 00' 03"E           L51         15.00'         N64° 59' 57"W           L52         6.67'         N25° 00' 03"E           L53         41.80'         N25° 00' 03"E           L54         10.00'         S64° 59' 57"E           L55         41.80'         S25° 00' 04"W           L56         8.15'	L35	7.63'	N3° 35' 54"W				
L3836.95'S64*59'57"EL39100.86'S42*24'30"EL402.64'S11*02'46"WL414.00'N25*00'03"EL4223.61'S64*59'57"EL430.86'N19*59'57"WL4465.02'N64*59'57"WL4515.00'N25*00'03"EL4638.39'S66*42'01"WL4726.76'N64*59'56"WL4821.20'N24*59'54"EL4918.08'N81*04'38"EL5012.71'N25*00'02"EL5115.00'N64*59'57"WL526.67'N25*00'03"EL5341.80'N25*00'03"EL5410.00'S64*59'57"EL5541.80'S25*00'03"WL568.15'N25*00'04"EL5731.83'S64*59'56"EL588.15'S25*00'04"WL5915.75'N64*59'56"WL600.50'S64*59'57"EL6120.22'S64*59'57"E	L36	17.21'	S64° 59' 57"E				
L39         100.86'         S42° 24' 30"E           L40         2.64'         S11° 02' 46"W           L41         4.00'         N25° 00' 03"E           L42         23.61'         S64° 59' 57"E           L43         0.86'         N19° 59' 57"W           L44         65.02'         N64° 59' 57"W           L45         15.00'         N25° 00' 03"E           L46         38.39'         S66° 42' 01"W           L47         26.76'         N64° 59' 56"W           L48         21.20'         N24° 59' 54"E           L49         18.08'         N81° 04' 38"E           L50         12.71'         N25° 00' 02"E           L51         15.00'         N64° 59' 57"W           L52         6.67'         N25° 00' 02"E           L51         15.00'         N64° 59' 57"W           L52         6.67'         N25° 00' 03"E           L53         41.80'         N25° 00' 03"E           L54         10.00'         S64° 59' 57"E           L55         41.80'         S25° 00' 04"W           L56         8.15'         N25° 00' 04"E           L57         31.83'         S64° 59' 56"W           L59         15.75'	L37	56.99'	S42°24'30"E				
L40         2.64'         S11° 02' 46"W           L41         4.00'         N25° 00' 03"E           L42         23.61'         S64° 59' 57"E           L43         0.86'         N19° 59' 57"W           L44         65.02'         N64° 59' 57"W           L45         15.00'         N25° 00' 03"E           L46         38.39'         S66° 42' 01"W           L47         26.76'         N64° 59' 56"W           L48         21.20'         N24° 59' 54"E           L49         18.08'         N81° 04' 38"E           L50         12.71'         N25° 00' 02"E           L51         15.00'         N64° 59' 57"W           L52         6.67'         N25° 00' 03"E           L53         41.80'         N25° 00' 03"E           L54         10.00'         S64° 59' 57"E           L55         41.80'         S25° 00' 03"W           L56         8.15'         N25° 00' 04"E           L57         31.83'         S64° 59' 56"W           L58         8.15'         S25° 00' 04"W           L59         15.75'         N64° 59' 56"W           L60         0.50'         S64° 59' 57"E           L61         20.22'	L38	36.95'	S64° 59' 57"E				
L41         4.00'         N25* 00' 03"E           L42         23.61'         S64* 59' 57"E           L43         0.86'         N19* 59' 57"W           L44         65.02'         N64* 59' 57"W           L45         15.00'         N25* 00' 03"E           L46         38.39'         S66* 42' 01"W           L47         26.76'         N64* 59' 56"W           L48         21.20'         N24* 59' 54"E           L49         18.08'         N81* 04' 38"E           L50         12.71'         N25* 00' 02"E           L51         15.00'         N64* 59' 57"W           L52         6.67'         N25* 00' 02"E           L51         15.00'         N64* 59' 57"W           L52         6.67'         N25* 00' 03"E           L53         41.80'         N25* 00' 03"E           L54         10.00'         S64* 59' 57"E           L55         41.80'         S25* 00' 04"W           L56         8.15'         N25* 00' 04"W           L57         31.83'         S64* 59' 56"W           L58         8.15'         S25* 00' 04"W           L59         15.75'         N64* 59' 56"W           L60         0.50'	L39	100.86'	S42°24'30"E				
L42         23.61'         S64*         59'         57"E           L43         0.86'         N19*         59'         57"W           L44         65.02'         N64*         59'         57"W           L45         15.00'         N25*         00'         03"E           L46         38.39'         S66*         42'         01"W           L47         26.76'         N64*         59'         56"W           L48         21.20'         N24*         59'         54"E           L49         18.08'         N81*         04'         38"E           L50         12.71'         N25*         00'         02"E           L51         15.00'         N64*         59'         57"W           L52         6.67'         N25*         00'         02"E           L51         15.00'         N64*         59'         57"W           L52         6.67'         N25*         00'         03"E           L53         41.80'         N25*         00'         03"E           L54         10.00'         S64*         59'         56"E           L55         41.80'         S25*         00'         04"	L40	2.64'	S11°02'46"W				
L43         0.86'         N19° 59' 57"W           L44         65.02'         N64° 59' 57"W           L45         15.00'         N25° 00' 03"E           L46         38.39'         S66° 42' 01"W           L47         26.76'         N64° 59' 56"W           L48         21.20'         N24° 59' 54"E           L49         18.08'         N81° 04' 38"E           L50         12.71'         N25° 00' 02"E           L51         15.00'         N64° 59' 57"W           L52         6.67'         N25° 00' 02"E           L51         15.00'         N64° 59' 57"W           L52         6.67'         N25° 00' 03"E           L53         41.80'         N25° 00' 03"E           L54         10.00'         S64° 59' 57"E           L55         41.80'         S25° 00' 04"E           L56         8.15'         N25° 00' 04"E           L57         31.83'         S64° 59' 56"E           L58         8.15'         S25° 00' 04"W           L59         15.75'         N64° 59' 56"W           L60         0.50'         S64° 59' 57"E           L61         20.22'         S64' 59' 57"E	L41	4.00'	N25°00'03"E				
L44         65.02'         N64*         59'         57"W           L45         15.00'         N25*         00'         03"E           L46         38.39'         S66*         42'         01"W           L47         26.76'         N64*         59'         56"W           L48         21.20'         N24*         59'         54"E           L49         18.08'         N81*         04'         38"E           L50         12.71'         N25*         00'         02"E           L51         15.00'         N64*         59'         57"W           L52         6.67'         N25*         00'         02"E           L51         15.00'         N64*         59'         57"W           L52         6.67'         N25*         00'         03"E           L53         41.80'         N25*         00'         03"E           L54         10.00'         S64*         59'         57"E           L55         41.80'         S25*         00'         04"E           L57         31.83'         S64*         59'         56"E           L58         8.15'         S25*         00'         04"	L42	23.61'	S64° 59' 57"E				
L45         15.00'         N25* 00' 03"E           L46         38.39'         S66* 42' 01"W           L47         26.76'         N64* 59' 56"W           L48         21.20'         N24* 59' 54"E           L49         18.08'         N81* 04' 38"E           L50         12.71'         N25* 00' 02"E           L51         15.00'         N64* 59' 57"W           L52         6.67'         N25* 00' 03"E           L53         41.80'         N25* 00' 03"E           L54         10.00'         S64* 59' 57"E           L55         41.80'         S25* 00' 03"W           L56         8.15'         N25* 00' 04"E           L57         31.83'         S64* 59' 56"E           L58         8.15'         S25* 00' 04"W           L59         15.75'         N64* 59' 56"W           L60         0.50'         S64* 59' 57"E           L61         20.22'         S64* 59' 57"E	L43	0.86'	N19° 59' 57"W				
L46         38.39'         S66* 42' 01"W           L47         26.76'         N64* 59' 56"W           L48         21.20'         N24* 59' 54"E           L49         18.08'         N81* 04' 38"E           L50         12.71'         N25* 00' 02"E           L51         15.00'         N64* 59' 57"W           L52         6.67'         N25* 00' 03"E           L53         41.80'         N25* 00' 03"E           L54         10.00'         S64* 59' 57"E           L55         41.80'         S25* 00' 03"W           L56         8.15'         N25* 00' 04"E           L57         31.83'         S64* 59' 56"E           L58         8.15'         S25* 00' 04"W           L59         15.75'         N64* 59' 56"W           L60         0.50'         S64* 59' 57"E           L61         20.22'         S64* 59' 57"E	L44	65.02'	N64° 59' 57"W				
L47         26.76'         N64*         59'         56"W           L48         21.20'         N24*         59'         54"E           L49         18.08'         N81*         04'         38"E           L50         12.71'         N25*         00'         02"E           L51         15.00'         N64*         59'         57"W           L52         6.67'         N25*         00'         03"E           L53         41.80'         N25*         00'         03"E           L54         10.00'         S64*         59'         57"E           L55         41.80'         S25*         00'         03"E           L56         8.15'         N25*         00'         04"E           L57         31.83'         S64*         59'         56"E           L58         8.15'         S25*         00'         04"W           L59         15.75'         N64*         59'         56"W           L60         0.50'         S64*         59'         57"E           L61         20.22'         S64*         59'         57"E	L45	15.00'	N25°00'03"E				
L48         21.20'         N24* 59' 54"E           L49         18.08'         N81* 04' 38"E           L50         12.71'         N25* 00' 02"E           L51         15.00'         N64* 59' 57"W           L52         6.67'         N25* 00' 03"E           L53         41.80'         N25* 00' 03"E           L54         10.00'         S64* 59' 57"E           L55         41.80'         S25* 00' 03"W           L56         8.15'         N25* 00' 04"E           L57         31.83'         S64* 59' 56"E           L58         8.15'         S25* 00' 04"W           L59         15.75'         N64* 59' 56"W           L60         0.50'         S64* 59' 57"E           L61         20.22'         S64* 59' 57"E	L46	38.39'	S66° 42' 01"W				
L49         18.08'         N81° 04' 38"E           L50         12.71'         N25° 00' 02"E           L51         15.00'         N64° 59' 57"W           L52         6.67'         N25° 00' 03"E           L53         41.80'         N25° 00' 03"E           L54         10.00'         S64° 59' 57"E           L55         41.80'         S25° 00' 03"W           L56         8.15'         N25° 00' 04"E           L57         31.83'         S64° 59' 56"E           L58         8.15'         S25° 00' 04"W           L59         15.75'         N64° 59' 56"W           L60         0.50'         S64° 59' 57"E           L61         20.22'         S64° 59' 57"E	L47	26.76'	N64° 59' 56"W				
L50         12.71'         N25* 00' 02"E           L51         15.00'         N64* 59' 57"W           L52         6.67'         N25* 00' 03"E           L53         41.80'         N25* 00' 03"E           L54         10.00'         S64* 59' 57"E           L55         41.80'         S25* 00' 03"W           L56         8.15'         N25* 00' 04"E           L57         31.83'         S64* 59' 56"E           L58         8.15'         S25* 00' 04"W           L59         15.75'         N64* 59' 56"W           L60         0.50'         S64* 59' 57"E           L61         20.22'         S64* 59' 57"E	L48	21.20'	N24° 59' 54"E				
L51         15.00'         N64° 59' 57"W           L52         6.67'         N25° 00' 03"E           L53         41.80'         N25° 00' 03"E           L54         10.00'         S64° 59' 57"E           L55         41.80'         S25° 00' 03"W           L56         8.15'         N25° 00' 04"E           L57         31.83'         S64° 59' 56"E           L58         8.15'         S25° 00' 04"W           L59         15.75'         N64° 59' 56"W           L60         0.50'         S64° 59' 57"E           L61         20.22'         S64° 59' 57"E	L49	18.08'	N81° 04' 38"E				
L52         6.67'         N25* 00' 03"E           L53         41.80'         N25* 00' 03"E           L54         10.00'         S64* 59' 57"E           L55         41.80'         S25* 00' 03"W           L56         8.15'         N25* 00' 04"E           L57         31.83'         S64* 59' 56"E           L58         8.15'         S25* 00' 04"W           L59         15.75'         N64* 59' 56"W           L60         0.50'         S64* 59' 57"E           L61         20.22'         S64* 59' 57"E	L50	12.71'	N25°00'02"E				
L53         41.80'         N25° 00' 03"E           L54         10.00'         S64° 59' 57"E           L55         41.80'         S25° 00' 03"W           L56         8.15'         N25° 00' 04"E           L57         31.83'         S64° 59' 56"E           L58         8.15'         S25° 00' 04"W           L59         15.75'         N64° 59' 56"W           L60         0.50'         S64° 59' 57"E           L61         20.22'         S64° 59' 57"E	L51	15.00'	N64° 59' 57"W				
L54         10.00'         S64*         59'         57"E           L55         41.80'         S25*         00'         03"W           L56         8.15'         N25*         00'         04"E           L57         31.83'         S64*         59'         56"E           L58         8.15'         S25*         00'         04"W           L59         15.75'         N64*         59'         56"W           L60         0.50'         S64*         59'         57"E           L61         20.22'         S64*         59'         57"E	L52	6.67'	N25°00'03"E				
L55         41.80'         S25° 00' 03"W           L56         8.15'         N25° 00' 04"E           L57         31.83'         S64° 59' 56"E           L58         8.15'         S25° 00' 04"W           L59         15.75'         N64° 59' 56"W           L60         0.50'         S64° 59' 57"E           L61         20.22'         S64° 59' 57"E	L53	41.80'	N25°00'03"E				
L56         8.15'         N25° 00' 04"E           L57         31.83'         S64° 59' 56"E           L58         8.15'         S25° 00' 04"W           L59         15.75'         N64° 59' 56"W           L60         0.50'         S64° 59' 57"E           L61         20.22'         S64° 59' 57"E	L54	10.00'	S64° 59' 57"E				
L57         31.83'         S64* 59' 56"E           L58         8.15'         S25* 00' 04"W           L59         15.75'         N64* 59' 56"W           L60         0.50'         S64* 59' 57"E           L61         20.22'         S64* 59' 57"E	L55	41.80'	\$25° 00' 03"W				
L58         8.15'         S25° 00' 04"W           L59         15.75'         N64° 59' 56"W           L60         0.50'         S64° 59' 57"E           L61         20.22'         S64° 59' 57"E	L56	8.15'	N25°00'04"E				
L59         15.75'         N64* 59' 56"W           L60         0.50'         S64* 59' 57"E           L61         20.22'         S64* 59' 57"E	L57	31.83'	S64° 59' 56"E				
L60         0.50'         S64* 59' 57"E           L61         20.22'         S64* 59' 57"E	L58	8.15'	S25°00'04"W				
L61 20.22' S64° 59' 57"E	L59	15.75'	N64° 59' 56"W				
	L60	0.50'	S64° 59' 57"E				
L62 10.00' N25° 00' 03"E	L61	20.22'	S64° 59' 57"E				
	L62	10.00'	N25°00'03"E				
L63 20.22' N64° 59' 57"W	L63	20.22'	N64° 59' 57"W				
L64 0.50' N64° 59' 57"W	L64	0.50'	N64° 59' 57"W				

	Curve Table					
CURVE #	LENGTH	RADIUS	DELTA	TANGENT	CHORD	CHORD DIRECTION
C1	106.34'	532.00'	011°27'10"	53.35'	106.16'	S19*16'05"W
C2	90.72'	250.00'	020 <b>°</b> 47'26"	45.86'	90.22'	S12°27'06"E
C3	173.96'	332.00'	030°01'21"	89.03'	171.98'	S27°26'27"E
C4	23.37'	480.00'	002°47'20"	11.68'	23.36'	S43°21'20"W
C5	448.78 <b>'</b>	190.00'	135°20'01"	462.51'	351.50'	N55°20'31"W
C6	115.88'	180.00'	036°53'09"	60.03'	113.89'	N06°07'05"W
C7	62.47'	80.00'	044°44'34"	32.93'	60.90'	N71°14'56"W
C8	57.65'	72.00'	045°52'48"	30.47'	56.13'	N71°49'03"W
C9	116.49'	72.00'	092°42'04"	75.48'	104.20'	N48°24'25"W
C10	116.49'	72.00'	092°42'04"	75.48'	104.20'	N48°24'25"W
C11	38.35'	72.00'	030°31'08"	19.64'	37.90'	S79°29'53"E